

SHAY SCANLON ARCHITECT

ARCHITECTURE PLANNING INTERIOR DESIGN Draft Leixlip Local Area Plan 2020 - 2026 The Planning Department, Kildare County Council, Áras Chill Dara, Devoy Park, Naas, Co. Kildare

Date 10th July 2019

Ref: 2005 35 Plan 11.Doc

RE: RE-ZONING SUBMISSION to Draft Leixlip Local Area Plan 2020 - 2026

For Lands at Marshfield House Mill Lane, Leixlip, Co. Kildare

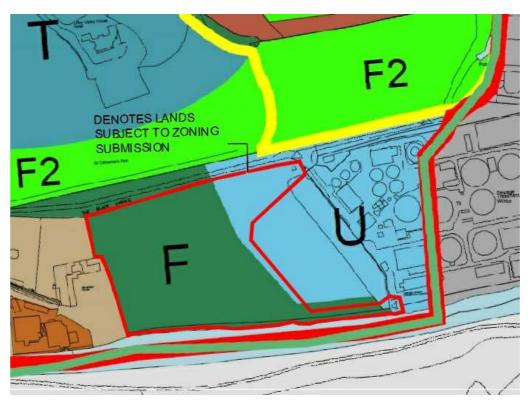
On Behalf of John Waldron the Landowner.

Dear Sir/Madam,

On behalf of our client **Mr. John Waldron**, of **Constant and Second Seco**

Location of Lands Proposed/Promoted for re-zoning to C New Residential.

The lands are located within walking distance to the east of town centre, situated between the River Liffey to the South, St Catherine's Park and Black Avenue to the North and the treatment plant to the east with Marshfield house and Mill Lane to the west.





KILMORE KILCOCK CO. MEATH

www.ssarch.i e shay@ssarch.ie

086 855 62 08

SHAY SCANLON B.ARCH MRIAI

FIG.1 Extract from the Draft Leixlip Local Area Plan 2020 – 2026, Zoning Map, Submission lands Outlined in red.

The current zoning is F Open Space amenity which in the context of being a privately own field has limited value in terms of the public access to this amenity. Refer to Fig. No. 1 above and the attached drawing 2005 35 Zoning 201.

The lands have a number of constraining elements, however allowing for these, applying the appropriate wayleaves and separation distances there is still sufficient lands available that can be built upon, a total of 7,700 sq.m (1.9 acres).

Refer to **Site Layout Plan (Constraints) drawing** map attached **Drawing 2005 35 Zoning 202.** This drawing outlines all the existing wayleaves and constraints and the remaining lands suitable for development.

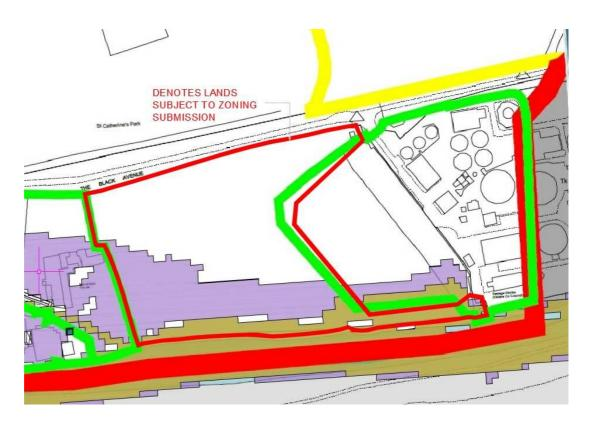


FIG.2 Extract from the Draft Leixlip Local Area Plan 2020 – 2026, Flood Assessment Map Submission lands Outlined in red.

From Fig 2 it should be noted that there are sufficient lands available outside of the flood risk area.

Revised Zoning Sought:

Refer to Drawing Site Layout Plan (Re-Zoning sought to C new residential) 2005 35 Zoning 203, copy attached, this drawing outlines the area which is free from any of the constraints listed previously and could be made available for development subject to the appropriate rezoning to **C New residential**.

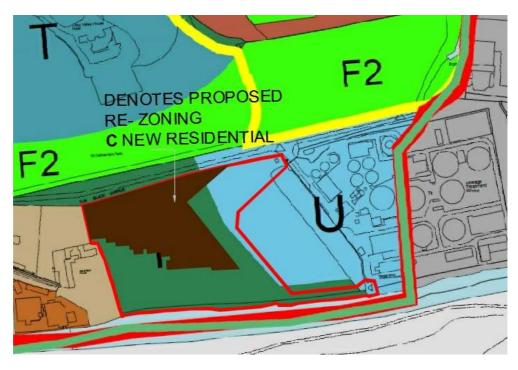


FIG.2 Extract from the Draft Leixlip Local Area Plan 2020 – 2026, Zoning Map, Submission lands Outlined in red with the revised zoning sought to C New Residential identified.

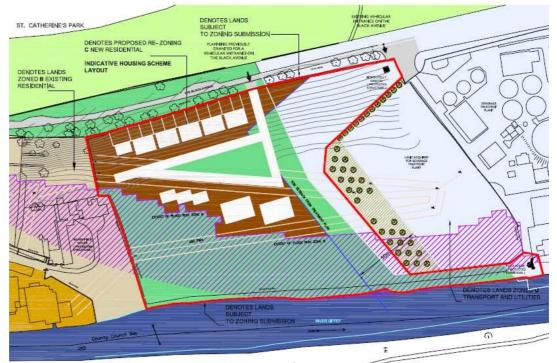


FIG.3 Schematic Housing Layout if the lands where re-zoned.

Figure 3 and drawing 2005 35 Zoning 204, Site Layout Plan (Re-zoning Sought to C New Residential Indicative Housing Scheme) illustrates by way of a draft schematic how the site may be laid out, respecting all the required setbacks and constraints resulting from existing infrastructure, to achieve a housing scheme.

The site if re-zoned, as requested, has the potential to provide approx. 25 to 30 housing units with a mix of houses and apartments. Access to the site can be either via Black Avenue or via Marshfield House and mill lane.

We would respectively request that the planners give serious consideration to these proposals for re-zoning the lands identified in finalising the development plan.

The potential to provide additional housing within the town in close proximity to all the available services and amenities and in the context of a national housing crisis would appear to be pragmatic, sustainable and sensible planning development.

We trust that these details are satisfactory and will result in a favourable re-zoning.

Yours Faithfully,

Shay Scanlon Barch MRIAI.

CC. Client.

Documents Attached.

Drawing No. 2005 35 Zoning 201

Site Layout Plan (Zoning as draft Development Plan)

Drawing No. 2005 35 Zoning 202

Site Layout Plan (Constraints)

Drawing No. 2005 35 Zoning 203

Site Layout Plan (Re-Zoning sought to C new residential)

Drawing No. 2005 35 Zoning 204

Site Layout Plan (Re-zoning Sought to C New Residential Indicative Housing Scheme)